DENVER TO DENALI RICHARD SEELEY BETH SEELEY

A Wildlife Photography Adventure

Denver to Denali

- August/Sept 2012
 - 60 days on the road and ferry by RV
 - 9 ferry ports on the Alaskan Marine Highway
 - 6 National Parks visited
 - 8700 miles traveled
 - Focused on wildlife photography and landscape
 - 14,000 images and 100 video clips
- June/July 2013
 - 43 days on the road by RV on the AlCan Highway
 - 10 days in the inner Denali
 - **1**0,000 images
 - Focused on wildlife and their newborns





Agenda

- Killer Whales and their Cousins, Vancouver Island, BC
- Kops in Ketchikan, AK
- Black and Brown Bears Don't Mix, Anan Creek, Wrangell, AK
- Juneau and Haines Alaska
- Dall in Denali
- The Inner Denali
- Chicken on the Road, AK
- Great Gray and Barking Buck in Yellowstone, WY
- Bears at Brooks, Katmai, AK
- Wildlife and Their Newborn

The Route – August/Sept 2012



Killer Whales and Their Cousins

Johnstone Strait, Campbell River,
 Vancouver Island, BC, CN



- Orcas aka Killer Whales are not whales, but dolphins. Apex predator that feed on dolphins – their cousins.
- Not a killer of people, except in movies and urban legend
- Traveled in zodiacs



Twin Fin



One Orca or Two?



Orca Torpedo



Tall Tail

LobtailingTail Slap



Driving With Dolphins

Surroundedby hundredsof dolphins



Driving with Dolphins Video http://youtu.be/Ae5qkQrTv0E

Dolphin Dinner



Dolphin Panic Flight Video

http://youtu.be/9Rs4g2lwn5M

No dolphins were injured or consumed in the making of this video

Arriving in Ketchikan, "First City"



Juneau

Two Totem Parks

Saxman Totem Park





Totem Bight State Park



Finding a nice, quiet campsite...

Maybe NOT so quiet...

What's that rustling in the bushes?



Early Morning Surprise!

5:45 am Wake-Up !

Bear loose in the area

Are these yours?

Solving the mystery



Anan Creek, Wrangell, AK

- Black and Brown Bears don't mix
 - Except at Anan Creek
- Hired a guide, 1 hour trip by jet boat from Wrangell
 - 30 minute hike on trail to the platform overlooking Anan Creek
 - Encounters on trail have been known to happen, guide carries a rifle.
- Photographed for a full day at the platform
 - Photography blind on the creek below the overlook platform
- Weather always a factor, especially in Alaska
 - Rainy, wet and cold





Brown Bears v. Black Bears


Black Bears

- **150-400** pounds, smaller than grizzlies
- Variety of colors: brown, cinnamon, pale yellow (spirit bear), black
- Climbs trees
- Will not kill you with one swipe of its paw, usually
- Brown Bears also know as Grizzlies
 - 220 to 1500 pounds
 - Responsible for more human fatalities
 - Hump behind head sagittal crest
 - Brown bear on the coast, Grizzly bear inland
 - Salmon v. berries



Brown Bear Family


Where is cub #3?



Cub #3 is Catching a Salmon



Fishing for Salmon is Hard Work



Love Eating a Fish



Lock Step on a Log




Carefree Climbing Cubs



Dunking For Salmon Video http://youtu.be/ad2Wg8sPSPs

Outhouse Break



Relieved



Juneau, Whales and Sea Lions

Juneau

- Capital of Alaska, population about 30,000
- Sea-locked; no roads in or out
- Near the mouth of the spectacular Mendenhall Glacier
 - .5 mi wide and 12 miles long
- Rainfall 58 inches/year, not the worst in US, but
 - People travel to Seattle to get away from the rain.
- Favorite tourist questions in Juneau
 - Does it rain all the time in Juneau? Answer?
 - Do they take America money in Juneau? Answer?
 - What is the altitude of Juneau? Answer?





Juneau from Tramway

Beautiful,Picturesque city





Humpback Whales



Best Shots - and

- Mendenhall
 Glacier
- JuneauHarbor
- Humpback
- Sea Lion





And Vacation Spot for – Do You Recognize This Man?



Rick Steves

- Tour guide author, operator and video producer
 PBS travel series
- First day in Alaska (he lives in Seattle)
- □ And We Were Giving Him Advice!

Haines, AK

- Rated #1 by Bird Watching Magazine for viewing eagles in the USA.
- September thru
 December 3,500 eagles arrive for the salmon feast on the Chilkat river





Fish Finesse

But not just eagles, also...



Grizzly Bears





Sushi Diving

Salmon Run

Rule for Grizzlies

Always keep at least one tourist between you and the bear



On To Denali National Park

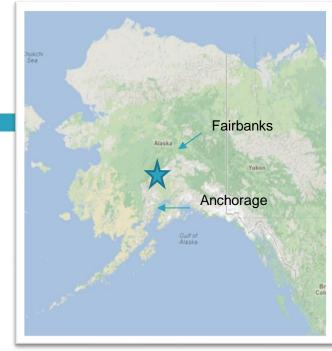


Dall in Denali

- Dall Sheep cousin to Colorado state animal:
 - the bighorn sheep
- Inhabit the northwest regions of North America.

In Denali, they are found on the high ridges.

All white coat, adaptation to blend into high alpine and subarctic environment.




Savage River Valley, Denali

- Overcast,
 mist, rain,
 cold
- But beautiful colors



A Long Hike to Find Sheep


Are we there yet?



Where Are Those Sheep?



Found Them – Five Sheep and



Six Photographers



Best Shots





Best Shots

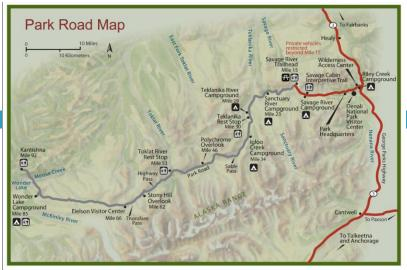
Full Curl7-8 years old

Ram



The Inner Denali

- That part of the Denali park road west of Savage River Gate (mile 15, mile 0 is the entrance)
- Special Pro Photo pass to drive private vehicle into the inner Denali
 - 6 days in Sept 2012
 - 12 days in June 2013.
 - Public must ride by bus.
- Unpaved, dirt road to Kantishna (mile 92, end of the line)



Tundra Colors





Bearberry and Blueberry turn red orange in the fall

Denali Colors






Denali Storm Lifting



Road to Kantishna and Wonder Lake



Road over Polychrome Pass

Under the Rainbow to



Denali – The Great One

- Official Name is Mt. McKinley
- Alpenglow Sunrise Reflection
- Sept 2012
- Just Us!





Denali During Summer Solstice - Sunset

June, 2013

Sunset - 12:21 am



Between Sunset and Sunrise

Dark?

Blue Hour – 3 hours long

Spectral light

Reflection Pond at Wonder Lake



Sunrise

Sunrise – 3:46 am

Just 3 hours later

Mile 75 on Denali Park Road



Denali Floating

Sunset

Stoney Dome



Continue to Part 2

How We Find Wildlife